



Appendix B

Overview of Mainlaying in Tseung Kwan O





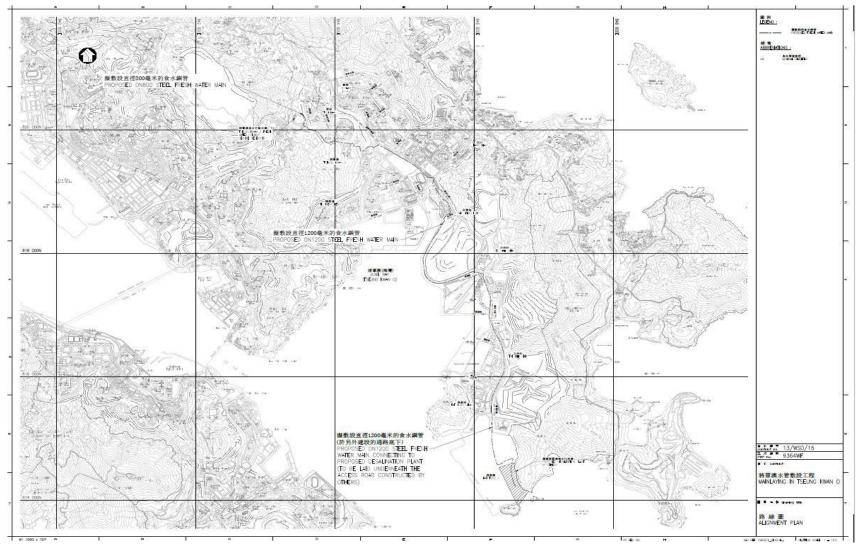


Figure B1. Overview of Mainlaying in TKO





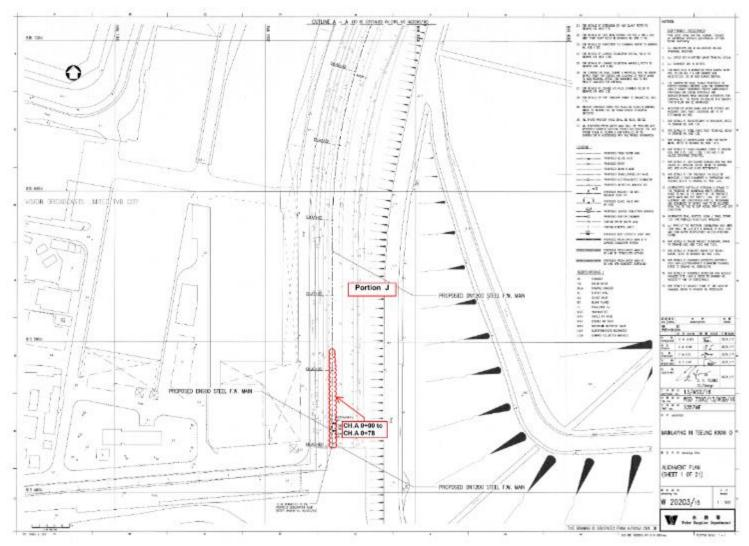


Figure B2. Location Plan for Portion J - CH.A 0+00 to CH.A 0+78





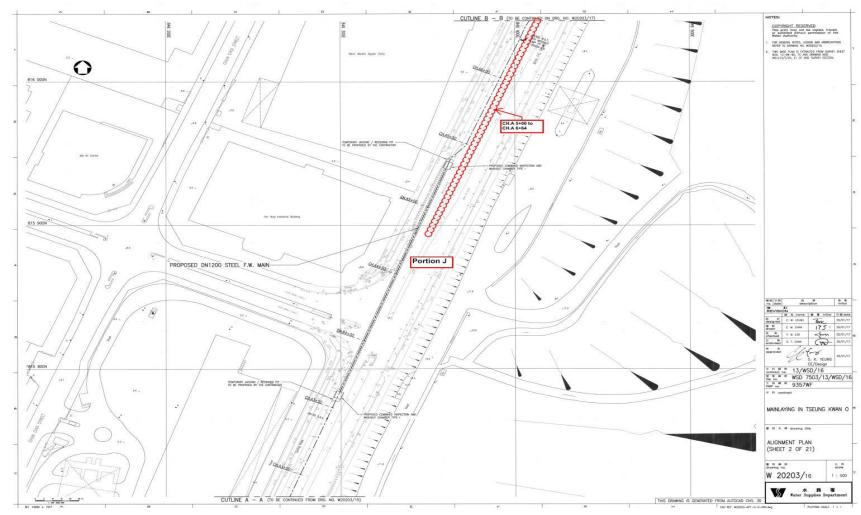


Figure B3a. Location Plan for Portion J - CH.A 5+00 to CH.A 6+64





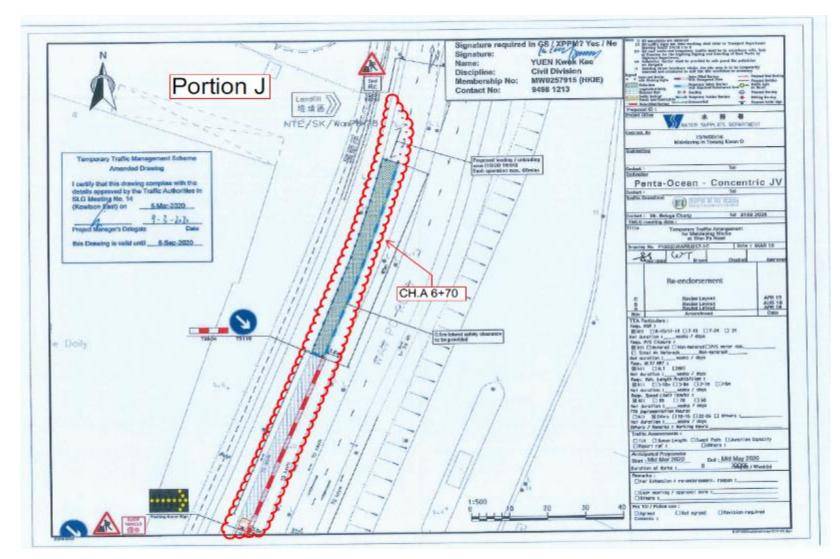


Figure B3b(i). Location Plan for Portion J - CH.A 6+70





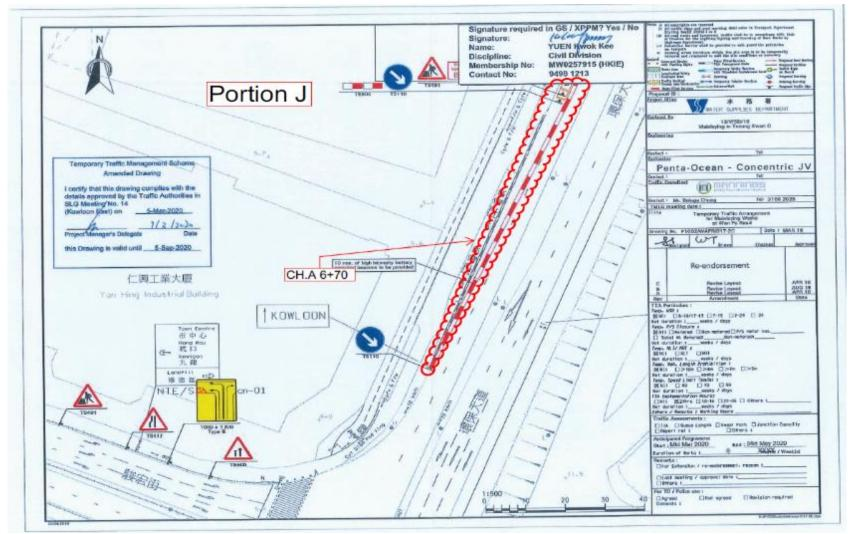


Figure B3b(ii). Location Plan for Portion J - CH.A 6+70





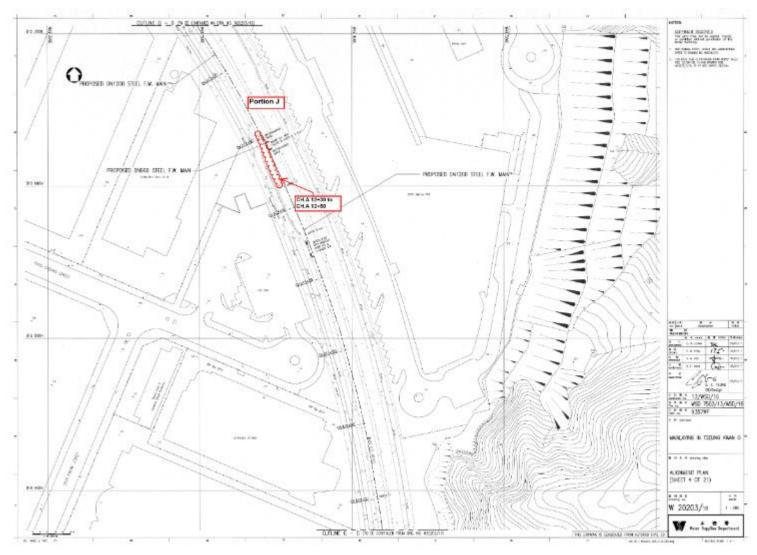


Figure B4. Location Plan for Portion J - CH.A 12+30 to CH.A 12+50

The copyright of this document is owned by Acuity Sustainability Consulting Limited. It may not be reproduced except with prior written approval from the Company.





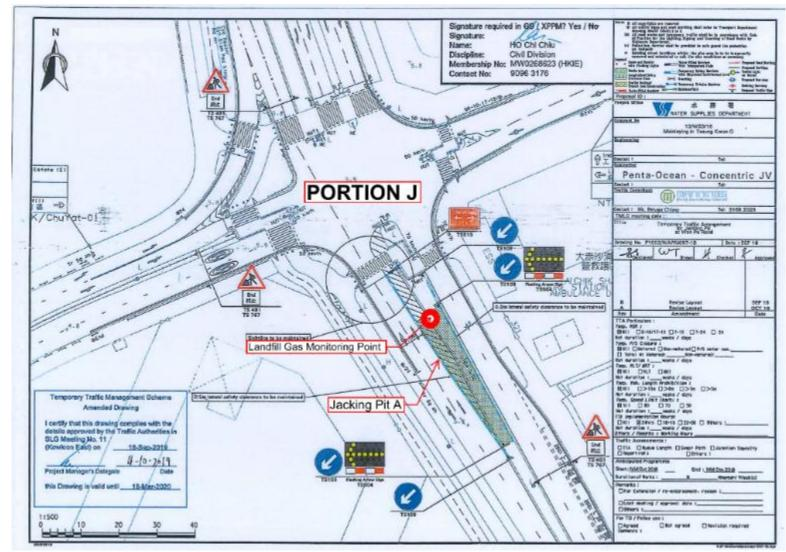


Figure B5. Location Plan for Portion J – CH. A13+50 to CH.A 14+00 (Pit A)





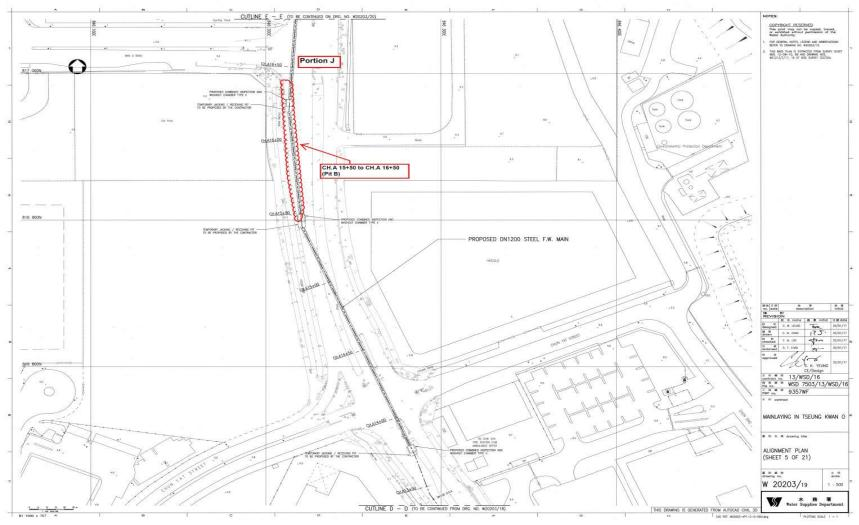


Figure B6. Location Plan for Portion J – CH. A15+50 to CH.A 16+50 (Pit B)





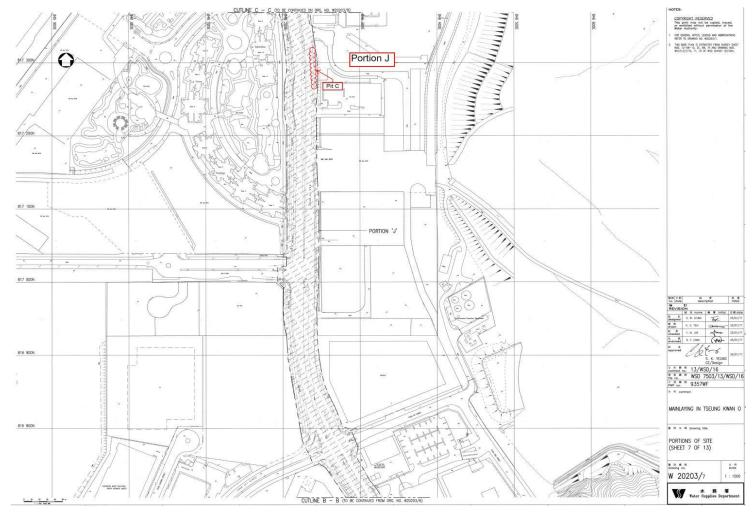


Figure B7. Location Plan for Portion J – CH.A 19+15 to CH.A 19+50 (Pit C)





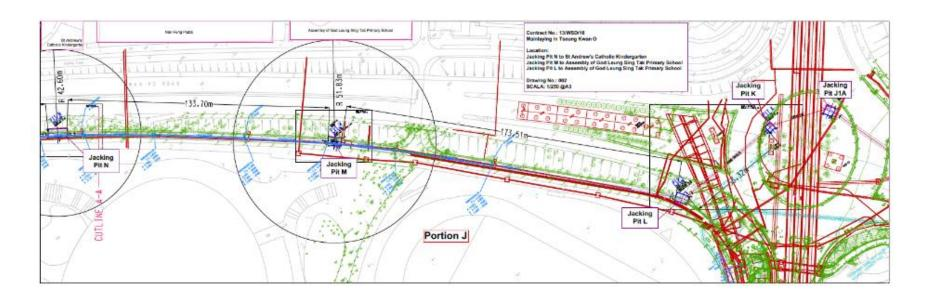


Figure B8a. Location Plan for Portion J – Pit L-M-N, K, J1A





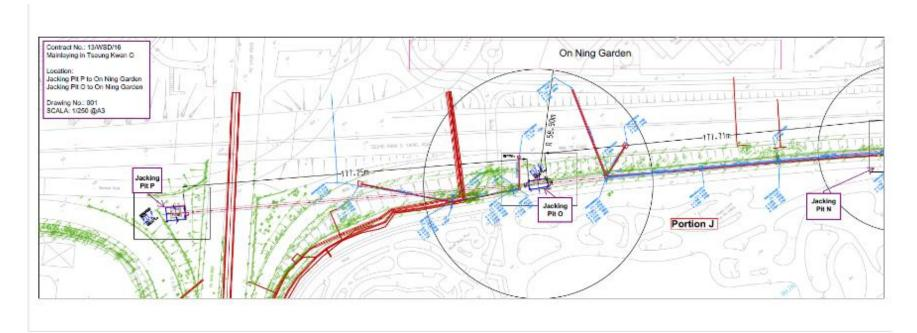


Figure B8b. Location Plan for Portion J – Pit N-O-P





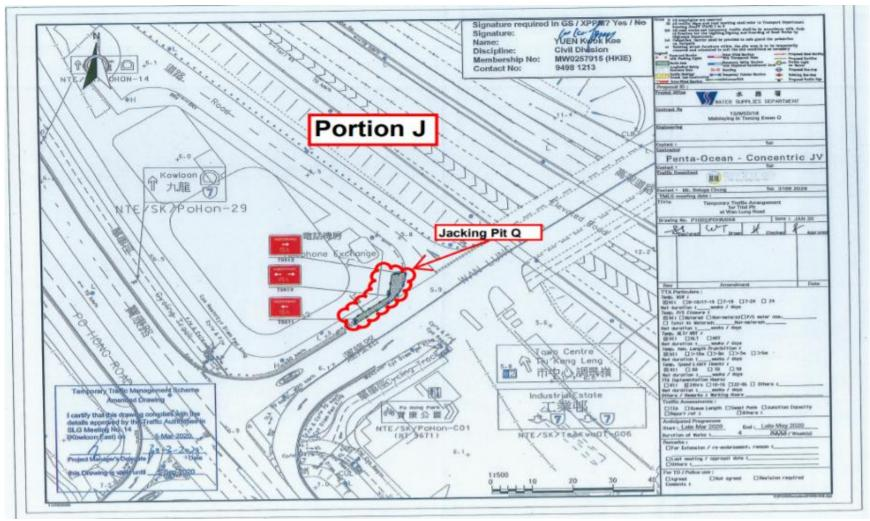


Figure B8c. Location Plan for Portion J – Pit Q





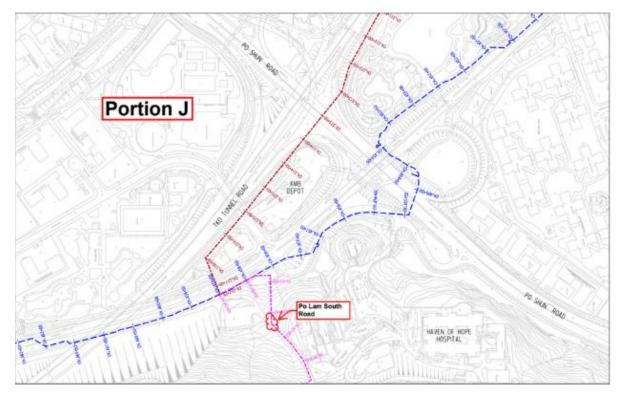


Figure B9a. Location Plan for Mau Wu Tsai 1

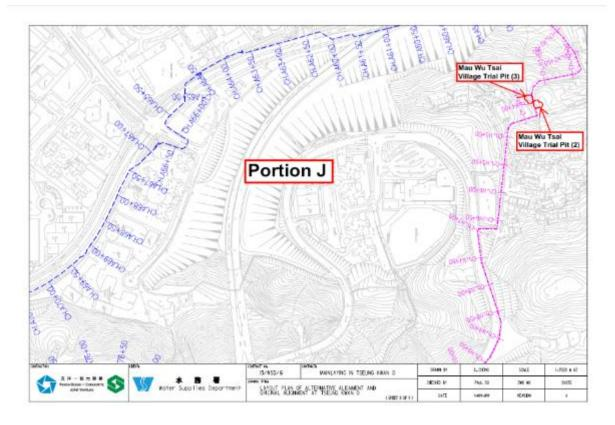


Figure B9b. Location Plan for Mau Wu Tsai 2 & 3





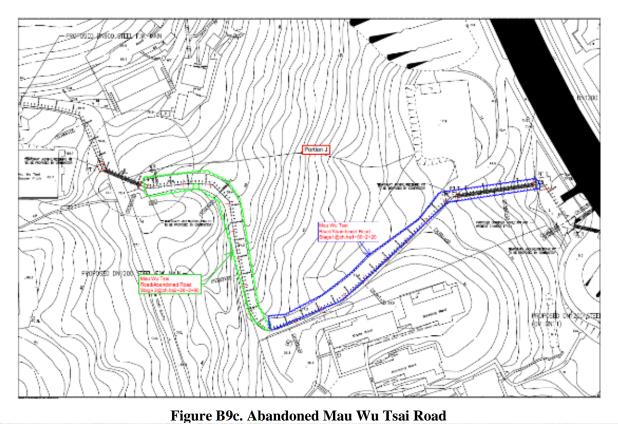




Figure B10. Location Plan for Jacking Pit F





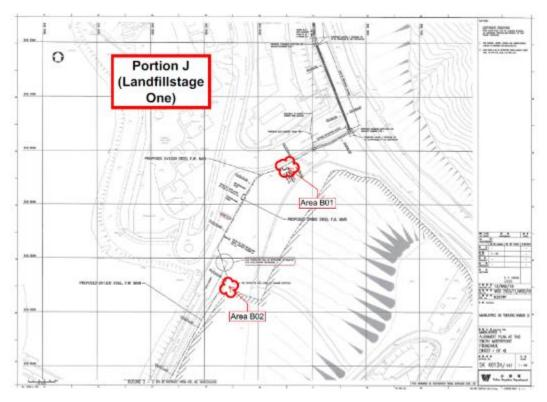


Figure B11a. Location Plan – Landfill Stage 1 (Area B01-B02)

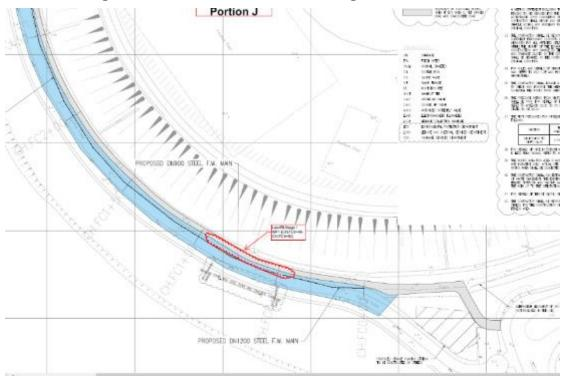


Figure B11b. Location Plan – Landfill Stage 1 (Area FC0+42 -FC0+92)





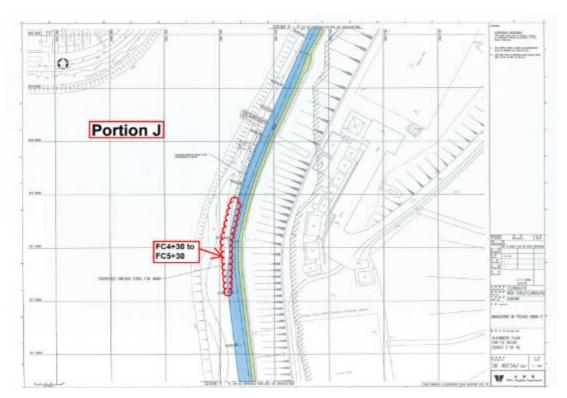


Figure B11c. Location Plan – Landfill Stage 1 (Area FC4+30 -FC5+30)

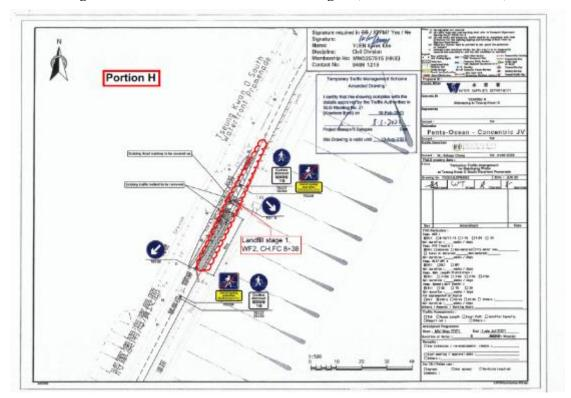


Figure B11d. Location Plan – Landfill Stage 1 (Area FC8+38)





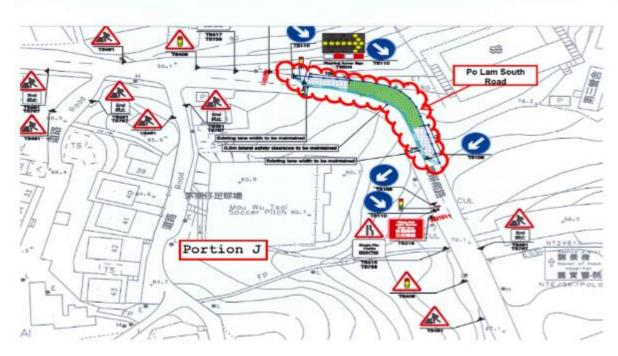


Figure B12. Monitoring Location - Po Lam South Road

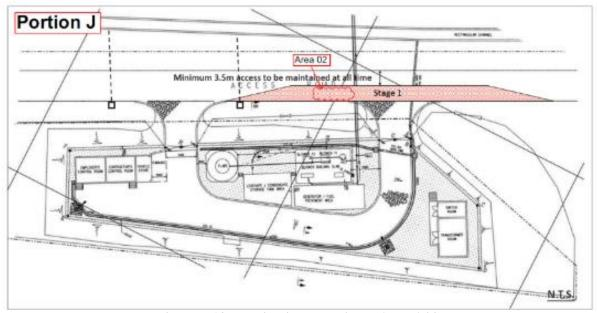


Figure B13. Monitoring Location – Area A02





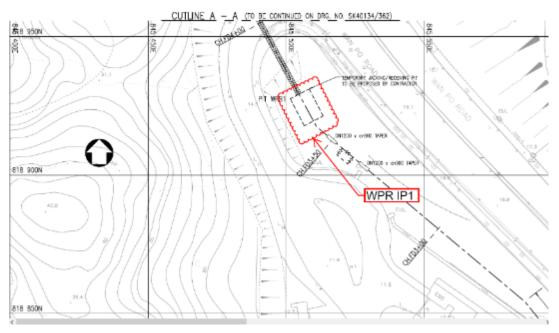


Figure B14. Location Plan for WPR IP1

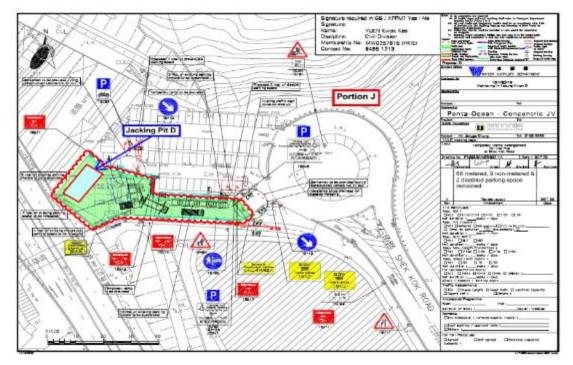


Figure B15. Location Plan for Jacking Pit D





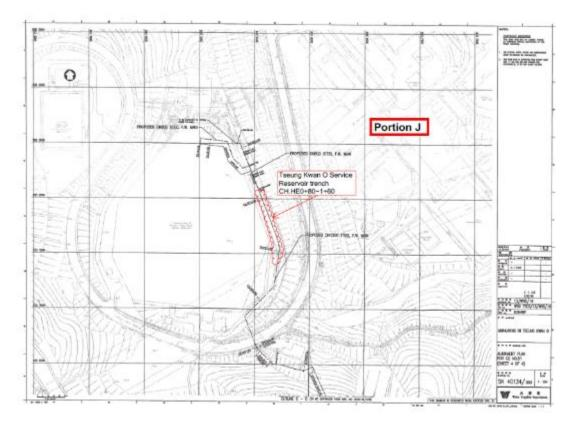


Figure B16. Location Plan for CH.HE0+80-1+60

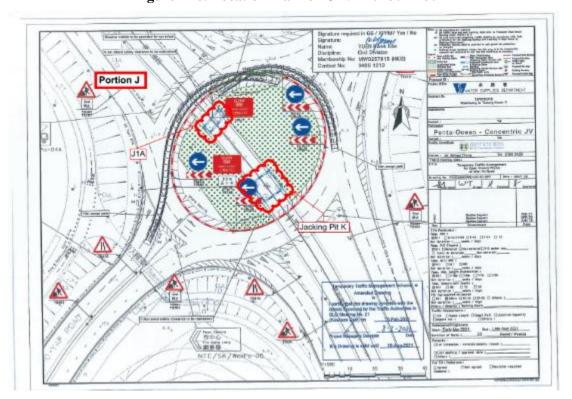


Figure B17. Location Plan for Pit K





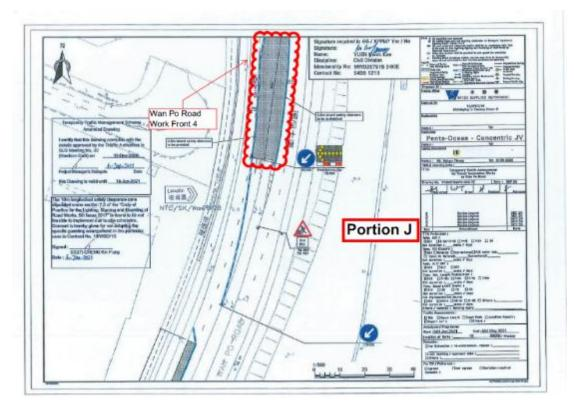


Figure B18a. Location Plan for Wan Po Road 4

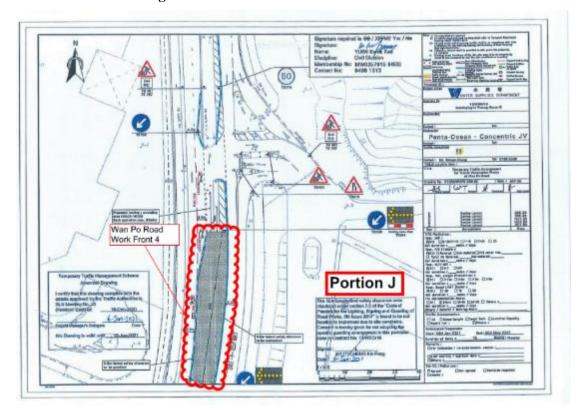


Figure B18b. Location Plan for Wan Po Road 4





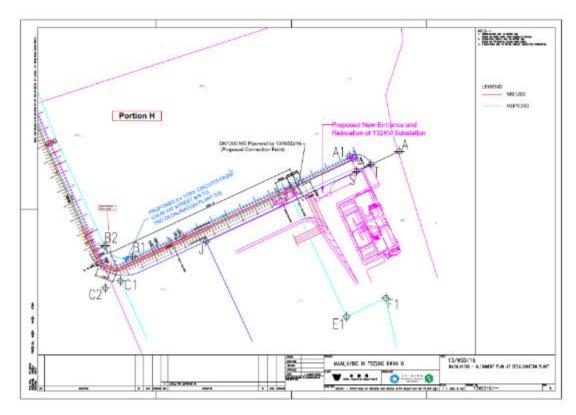


Figure B19a. Location Plan for CH.CT 0+07 – 2+58



Figure B19b. Location Plan for CH.CT 2+58 – 2+66





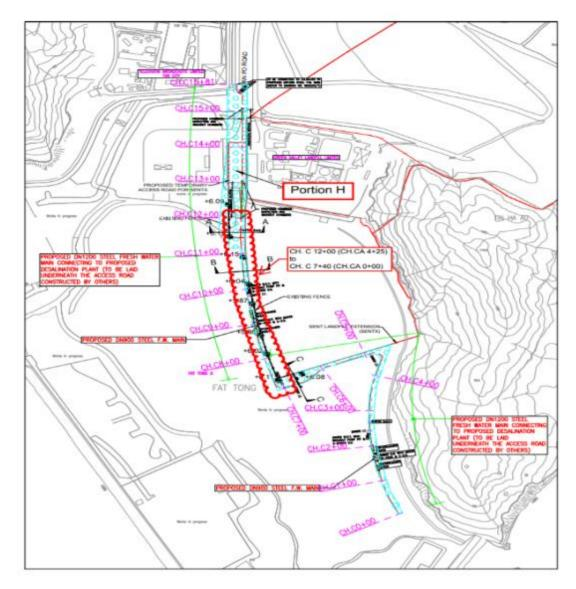


Figure B20. Location Plan for Portion H– CH.C 7+40 \sim CH.C 12+00 (CH.CA 0+00 \sim CH.CA4+25)





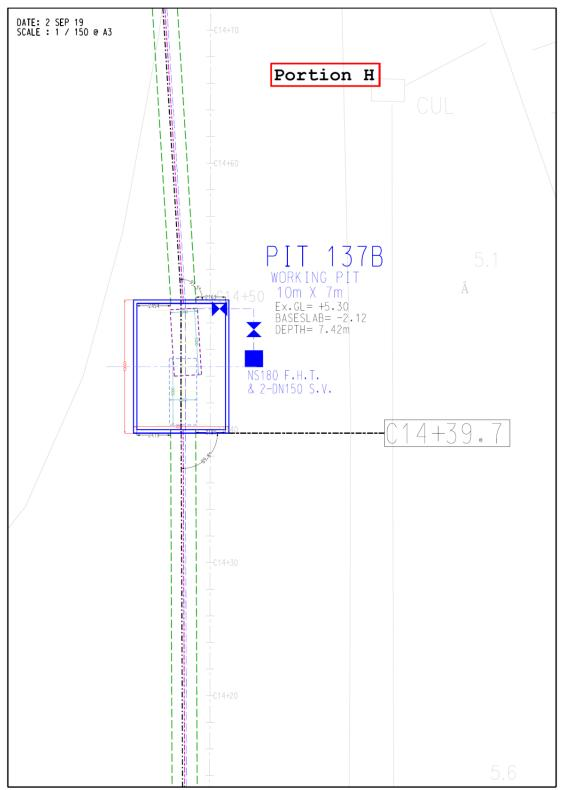


Figure B21a. Location Plan for Portion H-Pit 137B





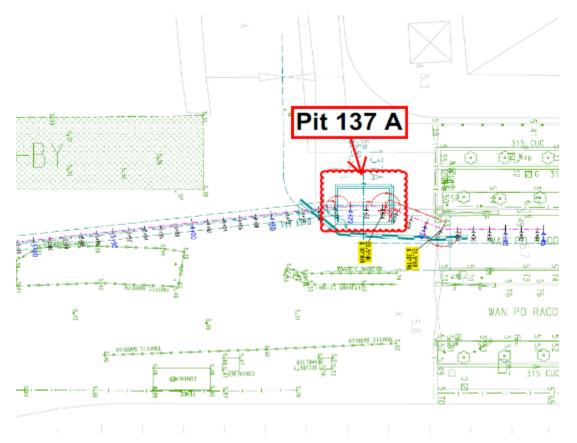


Figure B21b. Location Plan for Portion H-Pit 137A

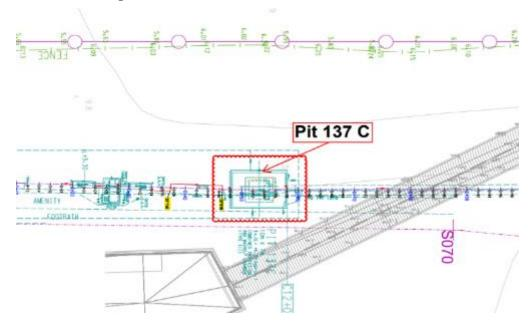


Figure B21c. Location Plan for Portion H-Pit 137C